

Email: editor@ijermt.org

www.ijermt.org

ANALYSIS OF TECHNIQUES OF RADIOACTIVE DEPOSITION IN THE AIR

January-2019 Volume 6, Issue-1

Pushpendra Singh Research scholar Maharishi University of information technology, Lucknow

Dr.Vikas Kumar Shukla Assistant Professor Maharishi University of information technology, Lucknow

Abstract

Albeit various components are remembered for the expression "non military personnel radioactive waste," the ongoing discussion for the most part focuses on exceptionally radioactive spent fuel from thermal energy stations. Thermal energy stations, clinical offices, organizations, and research tries have all created extra kinds of non military personnel radioactive waste. The removal of radioactive waste will be a significant subject in the on-going conversation with respect to atomic power. The spent fuel from atomic power offices should be kept nearby forever without even a trace of a public removal conspire. Planning endeavors are inferred by the longing to diminish the impacts of the huge radioactive material that could be released into the air during an atomic calamity. Countermeasures would generally depend on a prior characterisation of the development and dispersion of radioactive particles as well as the possible degrees of radioactive defilement in the beginning phases and without even a trace of field information. This paper offers a strategy for assessing radioactive molecule travel, dispersion, and ground deposition designs. The strategy starts by deciding the primary airflow bearings utilizing the air mass directions anticipated by the HYSPLIT model. Then, the RIMPUFF atmospheric dispersion model is utilized to decide the properties of every airflow example's dispersion and ground deposition.

Keywords: Radioactive, Deposition, Air, Hysplit, Rim puff, Atmospheric Dispersion

1. INTRODUCTION

Albeit various components are remembered for the expression "non military personnel radioactive waste," the ongoing discussion generally fixates on profoundly radioactive spent fuel from thermal energy stations. Thermal energy stations, clinical offices, organizations, and research attempts have all delivered extra kinds of regular citizen radioactive waste. The removal of radioactive waste will be a significant subject in the on-going conversation with respect to atomic power. The spent fuel from atomic power offices should be kept nearby for all time without a public removal conspire. Planning endeavors are inferred by the longing to decrease the impacts of the huge radioactive material that could be released into the air during an atomic

January-2019 Volume 6, Issue-1

disaster. Countermeasures would for the most part depend on a previous characterisation of the development and dispersion of radioactive particles as well as the expected degrees of radioactive defilement in the beginning phases and without any field information. This paper offers a strategy for assessing radioactive molecule travel, dispersion, and ground deposition designs. The strategy starts by deciding the primary airflow bearings utilizing the air mass directions anticipated by the HYSPLIT model. Then, the RIMPUFF atmospheric dispersion model is utilized to decide the properties of every airflow example's dispersion and ground deposition. Various items, including the most probable vehicle course, the spatial likelihood circulation of deposition, and the topographical likelihood dissemination of deposition over a particular predefined edge, can be gotten based on these outcomes.

The biological system is dynamic, and the change starting with one classification then onto the next happens continuously. The underlying conveyance of radionuclide species stored in a biological system will change because of connections and change processes in the climate, molecule development components, and dispersion processes. Thought to be versatile and possibly bio accessible are LMM species, colloids, and particles, which can be kept up with in sinks like soils and silt. Debased soils and silt, then again, may later on work as diffuse wellsprings of radionuclide because of remobilization processes, going about as brief sinks where radionuclide can be moved to the water stage because of intricacy with organics or because of redox processes. Deciding biological system transmission and take-up in uncovered creatures requires information about the radionuclide species that are transmitted from a source and saved in the climate, as well as data on how those species change over the long haul

2. REVIEW OF LITERATURE

BetülÇalişkan and Ali Cengiz Çalişkan (2018) - Connection of issue with "ionizing radiation," which alludes to high-energy electromagnetic radiation (X-or gamma beams) or - or - particles, can advance synthetic change that normally includes free extremists. This is on the grounds that ionizing radiation has a higher energy than different types of electromagnetic radiation. Examination of the EPR spectra of solids takes into account the recognizable proof of the free revolutionaries that are delivered when high-energy radiation is applied to them.

Nikhil Hadap (2018) - The Abraham Lorentz (AL) recipe of Radiation Response and its relativistic speculation, the Abraham Lorentz Direc (ALD) equation, are just relevant in circumstances in which a charged molecule is moving in an occasional (sped up) movement and afterward getting back to its underlying condition. Accordingly, both of these are instances of time-arrived at the midpoint of answers for the radiation reaction force. In this article, we have determined an extra articulation for the radiation response by following another methodology, starting with the basics, and moving gradually up. We are

January-2019 Volume 6, Issue-1

considering momentary changes in speed as opposed to occasional changes on the grounds that the previous is a more precise portrayal of the circumstance. What's more, we have shown that the new articulation for the Radiation Response contains no neurotic arrangements, which are tricky parts of the AL and ALD conditions and have been left unsettled for roughly 100 years.

Ali M Al-Rahim (2018) - Radiation is something that has forever been available on our planet and has been around starting from the dawn of history. Normally happening radioactive material (otherwise called NORM) can be found anyplace and can be tracked down in the world's outside, the floors and walls of our homes, schools, and workplaces, as well as in the food and drink that we polish off. The air that we inhale contains follow measures of radioactive gases. Radioactive components can be tracked down in our own bodies, including our muscles, bones, and tissue. These components happen normally.

Maria Csuros (2018) - This book offers a prologue to the essentials of test assortment, quality affirmation and quality control (QA/QC) in the field and research facility, test care, guidelines, and principles relating to natural contaminations. The example's assortment, conservation, and taking care of, as well as its authority and itemized field exercises, are totally canvassed in the text. It gives an outline of the event, source, and objective of poisonous contaminations, notwithstanding the guidelines and principles that are utilized to control them. Natural Testing and Examination for Professionals is a brilliant basic text for research facility instructional courses, especially those that show inorganic nonmetals, metals, and follow natural toxins and their location in ecological examples. This text was composed explicitly for professionals who work in natural examining and examination.

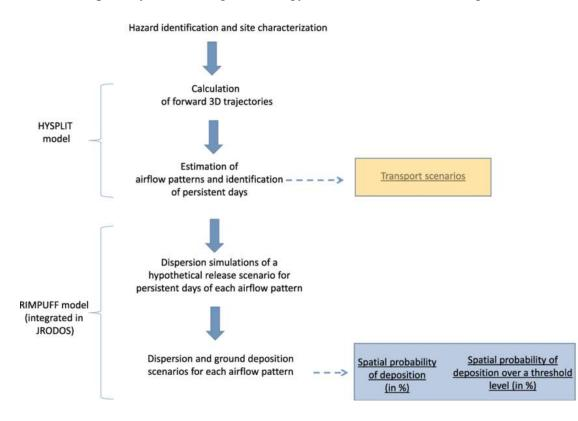
Richard E. Faw and J. Kenneth Shultis (2018) - A catch-all term for the energy that can be said to have been moved from radiation to issue. More specifically, the ingested portion alludes to the amount of energy that is taken up by a unit mass of issue because of openness to ionizing radiation. The dim (Gy) and the rad (rad) are the units utilized, and they are individually comparable to 1 J/kg and 100 ergs/g. Hence, 1 Gy approaches 100 rad. The rate at which a radioactive example is supposed to go through atomic changes per unit of time, otherwise called its rot rate. The Becquerel, abridged as "Bq," is equivalent to one rot each second, while the curie, curtailed as "Ci," is equivalent to 3.7 x 1010 rots each second. The core of a 4He particle, which is addressed by the image and comprises of two neutrons and two protons. Following the ingestion or inward breath of radioactive material into the body of an individual, the portion identical will keep on gathering over the rest of such individual's reality. The power applied between two charges by electrostatic aversion. It has a relationship that is contrarily corresponding to the square of the distance between the charges and is relative to the result of the charges.

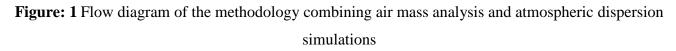
International Journal of Engineering Research & Management Technology

Email: <u>editor@ijermt.org</u>	January-2019 Volume 6, Issue-1
www.ijermt.org	

3. METHOD

Work is the primary methodological strategy used in the current investigation.





Many climatic conceivable outcomes, guaranteeing the biggest measurable example for recognizing the most probable airflow design, trailed by the highlights of dispersion and ground deposition.

For instance, exhibit how the computation and examination of countless directions and dispersion recreations, separately; lessen the impacts of individual mistakes of air mass directions in the assurance of the atmospheric vehicle pathways. The ongoing system is in this way founded on an outfit displaying approach, in which the gathering individuals, i.e., directions and dispersion reenactments, are made utilizing separate models with different starting conditions. The cycle is summed up in Figure 1.

3.1 Hazard identification and site characterization

The Worldwide Nuclear Energy Office (IAEA) characterizes an atomic and radiation mishap as an episode that has meaningfully affected individuals, the climate, or the office. A lot of radioactive materials, both in fluid and airborne structure, could be delivered into the climate in case of an atomic site fiasco. The gamble examined is the unexpected atmospheric arrival of radioactive material from atomic destinations. Once in

January-2019 Volume 6, Issue-1

the environment, obscene highlights considerably affect how foreign substances are scattered Given this, it is important to have earlier information and a portrayal of the area, for example, the key orographic highlights that influence the course and speed of surface breezes and, thus, the vehicle and dispersion of the crest in the climate.

3.2 Air mass trajectories: identification of airflow patterns and persistent days

At the point when collected north of a few seasons or years, air mass directions are regularly used to find and characterize airflow designs A data set of air mass directions can be grouped by their ways by applying bunch investigation, which can be applied utilizing various strategies which empowers the extraction of the connected airflow designs. One of the most generally utilized atmospheric vehicle and dispersion models locally of atmospheric sciences is the HYSPLIT model.

Directions are figured with HYSPLIT using the GDAS-NCEP meteorological information of the NOAA/ARL as the meteorological info (Air Assets Research facility). These documents contain a fleeting goal of 3 hours, a spatial goal of 1 1 (in scope and longitude), and 23 vertical levels (from 1 000 to 20 hPa, with 17 of them under 300 hPa). The capacity to create kinematic 3D directions, which are more precise than any remaining strategies, (for example, isobaric and isentropic), is the reason for the determination of GDAS records. Since vertical speed is remembered for GDAS documents, it is feasible to decide the direction's upward movement straightforwardly from the model's result for vertical breeze speed. Moreover, these documents are prompted for use while working the HYSPLIT model in districts with complex geography and an assortment of land utilizes .

With a run length of a day and a half and an underlying level of 100 m over the ground level (a.g.l), two kinematic 3D forward directions consistently — 00 and 12 UTC — are produced and recorded. The decision of the 36-hour forward directions was made on the grounds that they are adequately run of the mill to show the airflow designs rising up out of likely radioactive sources.

Utilizing the bunch philosophy incorporated into the HYSPLIT model, the length and arch of the direction bunches still up in the air. Fully intent on limiting contrasts between individual components having a place with similar group and boosting contrasts between different bunches, this system depends on varieties in the all out spatial fluctuation (TSV) between the various bunches created and the bunch spatial change (CSV). The CSV across all groups is added to make the TSV.

Beginning with N directions, the methodology consistently blends the two bunches that cause the littlest ascent in TSV until the directions are all held inside a solitary group. The TSV is determined for every blend, and its fluctuation during this cycle supports deciding the ideal number of groups, which is

January-2019 Volume 6, Issue-1

characterized as the quantity of bunches that best portrays the variety in air mass during a specific period (Stunder, 1996). This ideal figure is connected with the principal variety in the TSV rate above 40% between two groups in the scope of the past ten mixes as per the ongoing methodology.

The "constant" days inside each characterized set of airflow designs are those days on which the two directions (at 00 and 12 UTC) had a place with a similar bunch. The dispersion and ground deposition of every airflow design are then portrayed involving these days as an aide.

3.3 Atmospheric dispersion and ground deposition simulations

The JRODOS choice emotionally supportive network (Pack, 2017) consolidates the RIMPUFF model framework (Thykier-Nielsen et al., 1999), which is intended to reproduce the air dispersion of radioactive material delivered after an imaginary mishap situation in a NPP. RIMPUFF applies to both plain and inhomogeneous territory on a flat size of up to 50 km and does well with time-subordinate and spatially inhomogeneous meteorological conditions. This model responds to moving climatic circumstances by continuously delivering a progression of Gaussian-formed puffs at a specific rate on a foreordained lattice, mimicking the time-differing releases of airborne things.

RIMPUFF utilizes the Worldwide Gauge Framework investigation information (GFS-ANL) produced by the Public Habitats for Ecological Expectation (NCEP), which is open by means of the Wanderers site This meteorological information has a flat goal of 0.5 degrees (around 55 km) and a transient goal of 6 hours, enveloping a tension scope of 1 000 to 10 hPa with 26 standard strain levels. The primary measure for picking this dataset was the capacity to get these meteorological records for nothing and to grow the concentrate later on utilizing similar meteorological information sources. To ascertain meteorological data on the picked framework utilizing the information, the JRODOS meteorological pre-processor performs spatial introduction. It then, at that point, runs a "wind field model" to address the added breeze speed parts to guarantee the mass protection of the breeze field.

The source term prerequisites change contingent upon the atomic reactor and fiasco type (for example Awan et al., 2012). The radioactive hole to the climate during an atomic calamity is trying to decide right away, in light of the fact that it is commonly deficient and overflowing with vulnerability (Tich et al., 2018). The attributes of the source term, for example the hour of delivery, discharge length, level of delivery, movement delivered, and so forth, can be taken from existing examinations in NPPs (for example NUREG/CR-7110, 2013), which give a sensible assessment of mishap movement. These attributes are applicable for atmospheric dispersion and deposition studies. Three radionuclides — 131I, 90Sr, and 137Cs — cover the major nuclide types as far as dispersion and radiation properties as the source term in the ongoing system.

January-2019 Volume 6, Issue-1

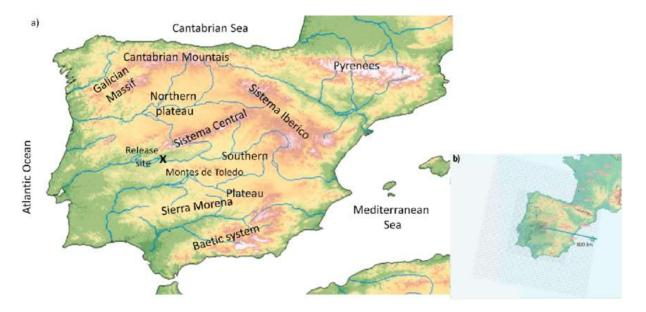
The JRODOS factual program is utilized to run day to day dispersion reproductions consequently. The goal of the reenactment framework is flighty. The network estimation picked is 800 km, which compares to framework cells with a base size of 2 km encompassing the spot of delivery, up to 50 km, 4 km up to 100 km, 8 km up to 200 km, 16 km up to 400 km, and 32 km up to 800 km. The expectation time for the dispersion reenactments is sufficiently long to ensure total deposition in the reproduced space.

3.4 CASE STUDY: ALMARAZ NP

With regards to the ANURE project, the current methodology overall was prepared at ALM NPP for quite a long time (2012-2016) .In the Southwest of the Iberian Landmass, near the Portuguese boundary, in the ALM NPP was the core of the displaying region (Fig. 2a). The Monfragüe Public Park and its Extraordinary Security Region, the Climate Fields neighboring the Arrocampo region, and urban communities like Caceres (70 km and 95 000 occupants), as well as the metropolitan areas of Madrid, the fourth-most crowded locale in Europe, are inside closeness to this area (200 km and 7.3 million individuals).

These are significant contemplations to make in a crisis or following a mishap.

The Iberian Landmass' perplexing orography essentially affects the spatial and fleeting conveyance of surface breezes in the picked region, making the district a decent contender for research on dispersion designs in complex territory under different meteorological circumstances. The Sistema Focal, what partitions the Iberian level into a northern and southern level, the Montes de Toledo toward the south, the Galician Massif in the northwest, the Cantabrian Mountains along the northern coast, and Sierra Morena framing the southern boundary of the ALM NPP are the significant mountain frameworks near the ALM NPP.



January-2019 Volume 6, Issue-1

Figure: 2 Area of study, and orographic features of Iberian Peninsula, and b) simulation domain. A black cross identifies the release site.

3.5 Airflow patterns identification

ALM NPP assessed 3644 forward directions somewhere in the range of 2012 and 2016 (two every day at 00 and 12 UTC). The change of the TSV all through the last 30 bunching consolidate blends is displayed in Fig. 3a utilizing the strategies depicted in segment 2.2. The subsequent eight groups were the best number. The mean vertical and flat dislodging of the eight created groups, as well as the extent of directions remembered for each bunch (recurrence of event) for the 2012-2016 time span, are displayed in Fig. 3b. It is vital to take note of that the two groups and directions address evaluations of the overall airflow instead of the exact way taken by an air package.

Fig. 3b showcases five unmistakable airflow designs: C1, C2, and C7 in the east, C5 and C8 in the north, C6 in the northwest, and C4 in the southwest (C3). These discoveries showed that easterly advections (42%) and nearby courses (32%) prevailed, with the excess airflow designs staying beneath the 14% edge. As per Maya-Manzano et al. (2016), the area of this site on the super southwest of Europe (somewhere in the range of 30 and 60) decides the recurrence of sea air masses showing up from the Atlantic Sea over this district. This airflow conveyance and the high level of westerly air masses are predictable with this. The semi extremely durable Azores high-strain and Icelandic low-pressure frameworks over the North Atlantic Sea administer the significant appearance of westerly breezes around here

Table 1 records the 1095 steady days that were found (addressing 60% of the all out number of days) and how they were classified via airflow designs from 2012 to 2016. Every one had an alternate scope of diligent days, going from 70% (C3) to 31% (C7). Inside each group, the quantity of tireless days had a uniform yearly circulation, eminently in the more normal bunches (e.g., C1 had a normal of 51 days and C3 had a normal of 82 days). Regardless, there were adequate quantities of constant days inside each example to guarantee a significant factual example.

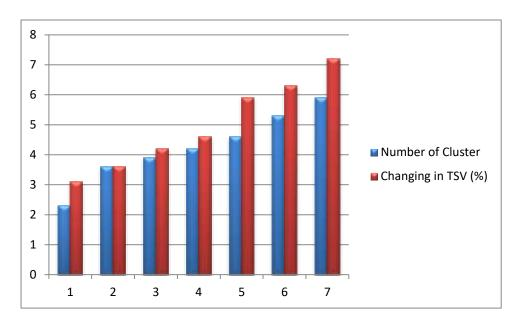
Atmospheric dispersion and deposition simulations

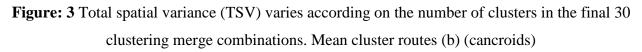
Number of Cluster	Changing in TSV (%)
2.3	3.1
3.6	3.6
3.9	4.2
4.2	4.6

International Journal of Engineering Research & Management Technology

Email: <u>editor@ijermt.org</u> Janua	ry-2019 Volume 6, Issue-1
<u>www.ijermt.org</u>	
4.6	5.9
5.3	6.3
5.9	7.2

Table: 1 Total spatial variance (TSV) varies according on the number of clusters in the final 30 clustering merge combinations. Mean cluster routes (b) (cancroids)





Items	Eastern (E)	Northwest (NW)	Southwest(SW)	Nearby (NB)
Cluster	C1	C2	C3	C4
Number of	2.6	3.2	4.2	4.9
pweisntent days				
(%)				
Yearly distribution	3.6	4.2	5.6	6.3
of persistent days				
2012	3.9	4.6	5.9	6.9
2013	4.2	5.3	6.2	7.5
2014	4.6	5.9	6.6	7.8
2015	5.2	6.3	7.2	8.3
2015	5.9	6.9	7.4	8.2
2017	6.3	7.2	8.2	8.6

Table: 2 Number of trajectories and persistent days in each cluster, as well as the persistent days' yearlydistribution, from 2012 to 2017.

International Journal of Engineering Research & Management Technology

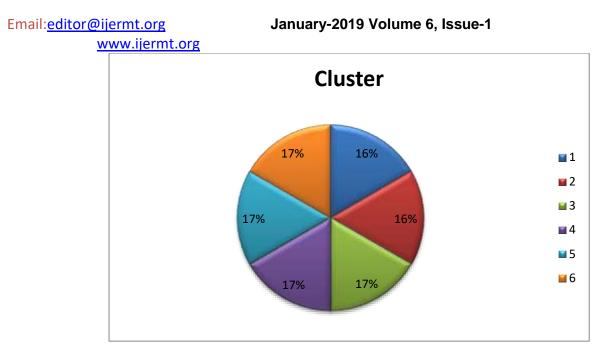


Figure: 4 Number of trajectories and persistent days in each cluster, as well as the persistent days' yearly distribution, from 2012 to 2017

The mishap arrangement utilized for this contextual investigation was an interior occasion welcomed on by a disengaged low head wellbeing infusion channeling break outside control, with 35 hours of offsite radioactive emanation. The relating source term (considering 131I, 90Sr, and 137Cs) has been gotten from the given delivery portions to the classes of incandescent light, soluble earths, and salt metals (NUREG/CR-7110, 2013), and gathered on an hourly premise. The source term has then been applied to the stock of 131I, 90Sr, and 137Cs of the ALM NPP, which is remembered for the JRODOS The delivery parts of 131I, 90Sr, and 137Cs during the ISLOCA mishap are portrayed in Fig. 4. The successful delivery level was higher than 50 m since it was figured there would be little intensity transition.

For each release, the model recreated the crest's dispersion for 83 hours (35 hours for the delivery followed by 48 hours for settling, as portrayed in area 2.3). Due to absent or harmed meteorological documents, a sum of 833 air dispersion reenactments and the determined deposition figures delivered substantial outcomes (out of 1095, or 70.9% of tireless days). The extent of determined days in each bunch went from 81% in C4 to 48% in C8. Notwithstanding this change, during the five-year time frame from 2012 to 2017, the quantity of recreations was measurably agent in all bunches. All out ground deposition values (amount of 131I, 90Sr, and 137Cs, in Bq m 2) at the 83rd hour made up every cell's model results

4. DATA ANALYSIS

January-2019 Volume 6, Issue-1

The results for the two medicines depicted in segment 2.3 are displayed in this part. A vector is built for every network cell and airflow design, holding the all out deposition esteems that were reproduced at the finish of every reenactment (83rd hour)

4.1 Spatial probability distribution of deposition

The probability that a framework cell will be impacted by deposition is shown by this investigation. The spatial likelihood dispersion of is represented in Fig 5.

Hours	Release
10	2.6
15	3.6
25	4.5
35	5.3
42	6.3
53	7.2
61	7.9

Table: 4 The release fractions of 131I, 90Sr and 137Cs during the ISLOCA sequence accidents

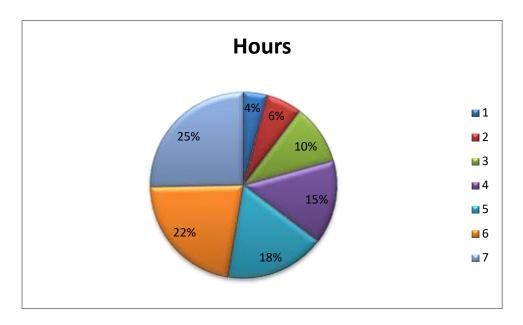


Figure: 5 The release fractions of 131I, 90Sr and 137Cs during the ISLOCA sequence accidents

For every one of the eight airflow types, complete deposition. By and large, the anticipated examples of surface ground deposition from the delivery point were reliable with the airflow examples' sign of the

January-2019 Volume 6, Issue-1

vehicle heading. After the 36 hours utilized as a kind of perspective for the group examination, the deposition for every airflow design scatters over a more noteworthy geographic region, which is associated with shifts in twist course and, thus, in weather conditions. In any case, in every airflow design, the maximal deposition likelihood happens generally along the related normal pathway (Fig. 5). It causes to notice the exceptionally minuscule region around the delivery point that is altogether affected by dépôt in C3, rather than those bigger regions shrouded in C6, C7, and C8. The variety of numerous meteorological variables influencing every airflow design represent this variety. A standard field of relative high strain in Spain (the Azores high-pressure framework) and stable circumstances leaning toward stale

4.2 Deposition over a threshold level

The probability that a network cell might contain stores over a particular movement fixation edge is given by this investigation. The graphical results show the spatial dissemination of action fixation values, for example, those predefined for defensive estimates in the early and center phases of a N/R crisis. As an outline, Fig. 6 presentations, for one of the eastern airflow designs, the probability of acquiring deposition values over specific contaminated segments (C1). The Nordic Rules and Suggestions (NGR, 2014) predefine five pollution limits for strong gamma and beta producers while consolidated, going from minimal defiled (under 100 kBqm 2) to exceptionally sullied (more than 10,000 kBqm 2). In this way, these levels offer a standard beginning stage for the genuine use of radiation security measures for public specialists.

Based on these discoveries, a few merchandise can be made. Fig. 7 portrays a last guide summing up the districts with movement fixations more noteworthy than 1 000 kBqm 2 or more 20% and half of being disinfected, individually, as indicated by NGR, 2014. This outline shows how the perplexing orography of the Iberian Promontory — like valleys, levels, and regions with mountain hindrances — impacts the dispersion of tufts notwithstanding the undeniable contrasts in the geographic disseminations of the areas that might be debased, as per airflow designs and the probability of being impacted. The Focal Mountains and the ALM NPP's situation along the west-east arranged part of the Tagus stream bowl both affect the dispersion, which is primarily along the southwest-upper east course.

5. CONCLUSION

This examination presents a strategy in light of dispersion demonstrating that predicts the probability of radioactive material deposition on the ground in view of verifiable meteorological information. The thought and approach include investigating air direction information and reenacting dispersion and deposition more than a five-year time span (2012-2016) utilizing the HYSPLIT and RIMPUFF models, individually. The ongoing methodology, which comprehensively covers many meteorological situations, offers an answer for

January-2019 Volume 6, Issue-1

address the ongoing single model's inadequacies. At the Spanish Almaraz NPP, the methodology was prepared utilizing HYSPLIT directions (3644) and RIMPUFF dispersion reproductions (833)

Following an imaginary ISLOCA mishap grouping of 35 hours (48 hours of deposition period), eight airflow designs have been laid out, and the possible impacted regions by deposition related with every one have been assessed. It has been resolved which areas have a 20 and 50 percent chance of surpassing an action grouping of 1,000 kBq/m2, individually. These discoveries uncover that the airflow design decision fundamentally affected the deposition results, showing the huge effect of wind conditions in deciding the district and size of the reaction in case of an atomic blast.

REFERENCES

- 1. Anspaugh L.R., Catlin R.J., Goldman M. The global impact of the Chernobyl reactor accident. Science. 1988;242(80):1513–1519. [PubMed]
- 2. der Hoven I. Deposition of particles and gases. Meteorol At Energy. 1968:1968.
- 3. Eckerman K.F., Leggett R.W., Nelson C.B., Puskin J.S., Richardson A.C.B. Oak Ridge, TN Oak Ridge Natl Lab; 1999. Federal Guidance Report No. 13: Cancer Risk Coefficients for Environmental Exposure to Radionuclides.
- 4. Franceschini G., De Leo E., Muchoney D. Food and Agriculture Organization of the United Nations (FAO); Rome: 2019. Jordan Land Cover Atlas.
- 5. Hanna S.R., Briggs G.A., Hosker R.P., Jr. 1982. Handbook on Atmospheric Diffusion.
- 6. Homann S.G., Aluzzi F. Lawrence Livermore National Laboratory; Livermore, CA 94550: 2020. HotSpot Health Physics Codes Version 3.1.2.
- 7. IAEA Derivation of the source term and analysis of the radiological consequences of research reactor accidents. Saf REPORTS Ser. 2008 No. 53.
- 8. Jordan Department of Meteorology Statistics of rainfall. Stat Rainfall. 2020 http://jmd.gov.jo/en/rainfall
- 9. Marzo G.A. Atmospheric transport and deposition of radionuclides released after the Fukushima Daichi accident and resulting effective dose. Atmos. Environ. 2014;94:709–722.
- 10. NOAA. Global Surface hourly integrated surface dataset. Natl. Centers. Environ. Inf. 2001 https://www.ncei.noaa.gov
- 11. NRC Alternative radiological source term for evaluating DBA at nuclear power reactors. NUREG. 2000;1:183.
- 12. Xoubi N. European Nuclear Society; Brussels, Belgium: 2011. Jordan's First Research Reactor Project: Driving Forces, Present Status and the Way Ahead. RRFM Eur. Res. React. Conf. Trans.

- 13. Xoubi N. Hourly wind data measurement from Irbid meteorological station 2015-2019. Mendeley Data. 2020:1.
- 14. Xoubi N. International Atomic Energy Agency; Vienna, Austria: 2013. Jordan Research and Training Reactor (JRTR) Utilization Facilities.
- 15. Xoubi N. Source term derivation and radioactive release evaluation for JRTR research and training reactor under severe accident. Sci. Technol. Nucl. Install. 2020;2020